Alaska State Library Historical Collections

Bayers, Lloyd H., 1911-1968 Captain Lloyd H. "Kinky" Bayers Collection, 1898-1967 MS 10

Alaska Historical Files

asl.historical@alaska.gov 907 465-2925 PO Box 110571 Juneau, Alaska 99811-0571

GAMBIER BAY

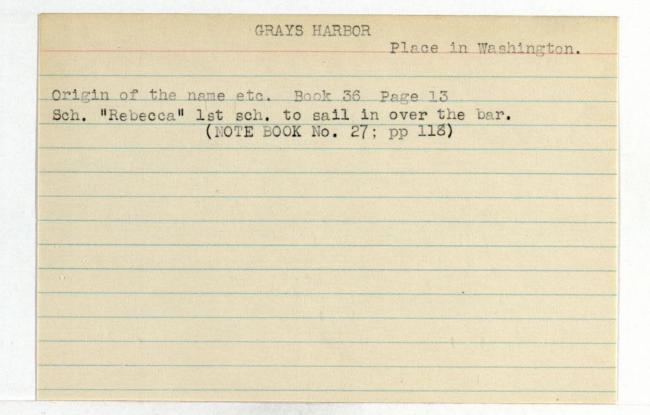
Admiralty Island

Emp. 9/4/1928/8 Henry 'Shorty' Hannah drowned in Snug Cove, He was in a skiff with Al Slagle, and Harry C. Shippy when the skiff capsized. The other two men managed to drift ashore with the skiff but Shorty struck out and soon went down. He was 28 yrs. old. Body recovered next day. He came to Juneau in 1918 and was married to Hilda Hendrickson, sister of Eshon and Waino Hendrickson, and Mrs Frank Heinke. 12/12/1936/8 Gus Lanart, known as 'Gasoline Gus" who is watching the Gambier Bay cannery for P.A.F. is reported m ssing since Dec. 3rd. 12/15/1936/8 Body of Gus Lanart found drowned at Gambier.

GAS POISONING

Dead or nearly so.

D.A.Disp. 11/28/1917 Martin Nelson, a crew man of the fishing str. "Knickerbocker" didd of gas-poisoning while the vessel was off Pt. Augusta yesterday.



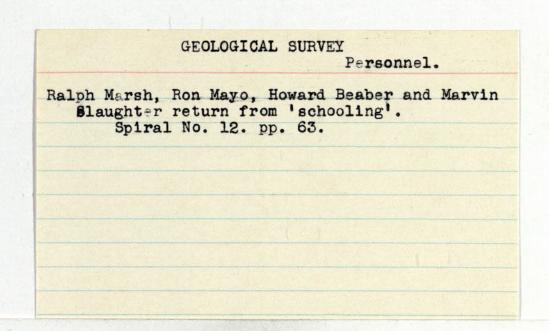
GEOGRAPHIC NAMES

Alaska

ALASKAN (Sitka) 2/21/1891 says in 1890 the Board of Geo. Names set proper spelling of many Alaskan names and places D.A.Disp. 8/14/1915 pp.5; V.G. Meanings of Indian Names in Alaska.

GEOGRAPHIC NAMES In Alaska 1. Ed Keithahn's article in J. Indep. (Juneau 1-A:pp35) 10/28/1948 New names given to Islands, Glaciers and Bays in Glacier Bay, by Board of Geo. Names. 1/29/1951/3 VG Board of Geo. Names rejects "Bilgewater Creek and "Bub Hill"

Geographic Names 11/18/1929/8 Mo nt Annahootz in Nakwasina Pass named for old Sitka Indian Chief.



GEOLOGICAL SURVEY

(U.S.)

1889-1905

Began with the work of Mr. I.C.Russel in Yukon valley in 1889 and continued by Russel in 1890-91 in St. Elias region. 1895 Becker and Dall reported on gold and coal

1900- Cape Nome, and Norton Bay- F.C.Schrader, A.H.Brocks.
1901- Same area by Brooks, Geo.B.Richardson, Art. J.Collien and Walter C. Mendenhall.
1902- Ketchikan district- Mr. Brooks.
1902- N.W. Seward peninsula- Mr. Art. J. Collier.
1902- Fort Hamlin to Kotzebue Sound- also adf. rivers by

Walter C. Mendenhall 1903- Coal in Yukon area- Collier.

1903-1903 Mineral in Mt. Wrangell dist. Mendenhall and Schrader.

1904- Tin in York district. Arthur J. Collier.

1904- Northern Alaska, Koyukuk, Colville rivers and to

Cape Lisburne. Frank ?C. Schrader and Peters

1904- Porcupine Placer District- Chas.W.Wright.
1905- Fairbanks Placers of Seward Pen. Fred H.Moffit.
1905- Petroleum Fields and Bering River coal. Geo.C. Martin.
1905- Gold in Fairbanks, Fortymile and Birch Crick by Louis M. Prindle.
1905- Cooper river country by Mendenhall
1905- Juneau gold belt and Admiralty Island by Arthur C.Spencer, and Chas W.WFight.

GEOLOGICAL SURVEY

D.A.Disp. 7/21/1915 pp,4; Geo. H. Canfield of the U.S.G.S is in Juneau for the purpose of measuring streams, etc. He has established a number of 'flow-stations'--on Fish Cr (Thorne Arm), Shrimp Bay, Baily Bay, Karta River Mill Creek, near Wrangell, Warm Springs Bay and several in Port Snettisham.

Emp. 6/5/1947/5 Geological Survey Plans Truman for Reelection! (???)

See card on Ralph E. Marsh.

10/7/1948/2 USGS opens bid for diesel boat for stream work

10/14/1948/7 USGS accepts bid of \$17,500. for "Gov. Elisa P. Ferry" Used by Navy for awhile on P. Sd., later sent to Kodiak, then sold to Yakutat man and Hardy

Trefsgar too over when he died.

11/29/1948/8 Wash. office O.K's purchas of "Elija P.Ferry" 4/1/1949/7 Marsh opens sub-office in Palmer. M.J.Slaughte to come on May 3re.

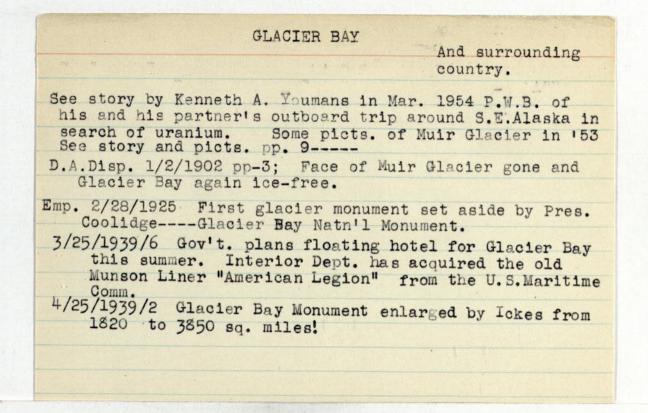
4/9/1949/3 "Watres" goes on first gaging trip. Capt. Smoky Thomas. To Glacier Bay.

GEORGIA-PACIFIC CO. See more in this file under PULP MILLS 1. 2. Asks Lemon Creek power license. (J. 9; pp. 22)

	GLACIERS
Sult	All Alaskan
1/	Malan A. C. Tully 157 and 94
44	Taku A.S. July '53. pp 24 Glacier Bay " " " "
2.	White River Glacier A.S. July '53. pp. 40
	Matanuska Glacier A.S. Aug. 153. pp 31
	Unnamed glacier near Whittier. A.S. Sept. 53. pp 27
	.Disp. 8/1/1912 says Grand Trunk Glacier in Glacier Bay
	oved back nearly a mile during month of July, (1912)
6 1	his now gives Canada a new port on salt water in Alaska.
7.	Davidson Glacer. pp. 14; Feb. 1955 A. Sportsman.
7. 3. 1	Davidson Glaceer. pp. 14; Feb. 1955 A. Sportsman. Hubbard Glacier near Yakutat. pp. 23, A.S. Aug. 1955.
7. 3. 1	Davidson Glaceer. pp. 14; Feb. 1955 A. Sportsman. Hubbard Glacier near Yakutat. pp. 23, A.S. Aug. 1955.
7. 3. 1 9. (Davidson Glaceer. pp. 14; Feb. 1955 A. Sportsman. Hubbard Glacier near Yakutat. pp. 23, A.S. Aug. 1955. Columbia Glacier. Pict. and story A.S. Dec. 1950;pp14.
7. 3. 1 9. (Davidson Glaceer. pp. 14; Feb. 1955 A. Sportsman. Hubbard Glacier near Yakutat. pp. 23, A.S. Aug. 1955.
7. 3. 1 9. (Davidson Glaceer. pp. 14; Feb. 1955 A. Sportsman. Hubbard Glacier near Yakutat. pp. 23, A.S. Aug. 1955. Columbia Glacier. Pict. and story A.S. Dec. 1950;pp14.
7. 3. 1 9. (Davidson Glaceer. pp. 14; Feb. 1955 A. Sportsman. Hubbard Glacier near Yakutat. pp. 23, A.S. Aug. 1955. Columbia Glacier. Pict. and story A.S. Dec. 1950;pp14.
7. 3. 1 9. (Davidson Glaceer. pp. 14; Feb. 1955 A. Sportsman. Hubbard Glacier near Yakutat. pp. 23, A.S. Aug. 1955. Columbia Glacier. Pict. and story A.S. Dec. 1950;pp14.
7. 3. 1 9. (Davidson Glaceer. pp. 14; Feb. 1955 A. Sportsman. Hubbard Glacier near Yakutat. pp. 23, A.S. Aug. 1955. Columbia Glacier. Pict. and story A.S. Dec. 1950;pp14.
7. 3. 1 9. (Hubbard Glacier near Yakutat. pp. 23, A.S. Aug. 1955. Columbia Glacier. Pict. and story A.S. Dec. 1950;pp14.

		GL	ACIERS			
2/12/1937 plane	Black Raj is ready				oadhouse.	A
6/18/1937	Portage G Ketchik in					lacier
		1. 1. 1. 1. 1. 1. 1. 1. 1. 1. 1. 1. 1. 1				
		and the second		Service (N. Charles	-
-				-		
				1		

GLACIERS 5/25/1928\$3--Hubbard Glacier in Yakutat Bay is advancing, while others in the same area are receeding. See pp. 12 in Alaska Sportsman for Jan. 1956 for picts. and story about Black Rapids Glacier



GLOBE-TROTTERS, HARLEM Basket-ball team 1. Pict. of Abe Saperstein, etc. (NB 24; pp 20) Pict. of Tom Spencer (NB 24; pp 20)
 Acts roundly applauded. (NB 24; pp 24)
 1200 see them in Ketch. (NB 24; pp 25)

GODDARD HOT SPRINGS

Near Sitka ..

Empire: 8/26/1919/ pp. 6/ Camp Id. near Goddard, named by Guests. Emp. 5/30/1922 Forest fire near Goddard threatens sanitarium.... Emp. 5/31/1922 More about Goddard ... PATHFINDER Oct. 1920 pp.11. Sitka Hot Springs dates back to the coming of the Russians to Sitka about 1804 It was used by the Indians before that and it was through them that the Russians probably found out about the springs At one time, prior to purchase by U.S. in 1867 the Russ. maintained a large sanitarium there. A famous Indian doctor held great power over his people by claiming the springs to be a concoction of his own, and the Indians believe that his children and children's children, held the same wonderful power over sickness and disease. Sir Geo. Simpson, of the Hudson Bay Co. in his cruise of the Norther Wilds in 1840, makes note of his stay at

Sitka Hot Springs, and also testifys to the Curative prop-

erties of the water.

In 1920 accommodations at the Sanitarium could be had for \$3.00 per day and up, everything included. Also you could rent cabins near by for ten to twenty-five per mo. The launch "E.D.M." was running regularly from Sitka to the Alaska Sanitarium Co. at Sitka Hot Springs at this time. (Goddard must have taken over later) PATHFINDER Mar. 1925 pp. 10. Russians built a hospital therein 1841. Stories of marvelous cures handed down throughout the years. Owned and managed by L.F.Goddard, M.D.

GOLD

Alaska discoveries, histories, etc.

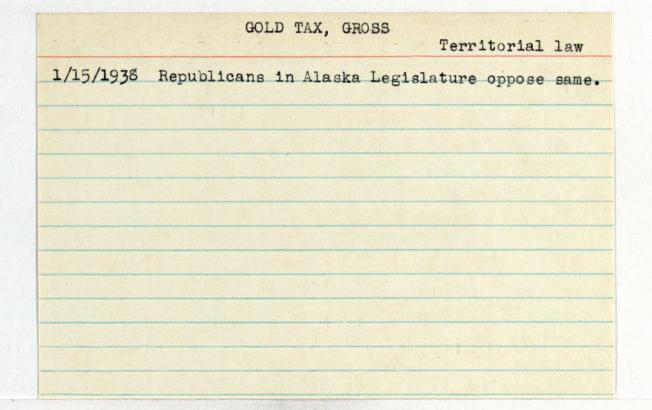
1. D.Id. News: May 1, 1901 Gold first reported in Taku River in 1867. This is the first discovery of placer gold in Alaska. J.C.M.R. 3/12/1891 A man named Marshall, not Sutter, discovered gold in Calif. in 1848---V.G. pp.2.. 7/17/1939 Alaska gold production in 1938 largest in histor YOUTH'S INSTRUCTOR --- 1/28/1958 -- Word GOLD comes from an ancient Sanskrit work that means "to shine". Gold is the most universal of metals, being found in its natural state throughout the world. It can be beaten to a thickness of 1/300,000th of an inch, and one gram of gold can be stretched into two miles of wire. It does not corrode rust, tarnish, disintegrate, or crumble See pict. of largest nugget a/s silver dollar in A.S. for Apr. 1958 pp 28. D.A. Disp. 1/6/1916/4 VG. story of 18 gold-skkers of 1897 who went in and only 4 came back --- rescued by "Wolcott"

GOLD MINES S.E.Alaska (History) 1. Mention of "Gold Standard Mine" in Helm Bay-- see Stikine River Journal 1/14/1899 2. Ketchikan Mining Journal for 1901 good source of info. for various early mines in S.E.Alaska.

	GOLD RUSH
	Picts. and stories
1.	Page 16 July 1952 Alaska Sportsman (E.L.Martinsen)
	For more see cards on Dawson, Skagway, Dyea etc.
3.	Gold discoveries at Sitka, Yakutat and Juneau in the ALASKAN (Sitka) for 6/23/194; 7/7/194; 7/14/194
4.	"Circle of Gold" Mattinsen (A.S. June '53. pp 14
5.	"Big Nuggets and Yellow Dust." Martinsen Page 16
	A.S. Sept. 1953. 'The Ancient Channel' by Martinsen. pp.18; Jan. '54
	Alaska Sportsman.
7.	The Amazing Bonanza and Eldorado' by MartinsenSee pp.8; May, 1954 Alaska Sportsman.
8.	Black Sand and Gold Hill (Ella Lung Martinsen) See
	pp. 16, ALASKA SPORTSMAN June, 1954
9.	Good picts. and story. ALASKA SPORTSMAN Oct. 1954 pp. 12, 'The Stampeder" including Dexter Creek, Dyea Trail scene in summer, Nome beach village.
	Dyea Trail scene in summer, Nome beach village.

Emp. 12/31/1923 Stampede to swene of new gold strike at Mayo, Y.T.
A.S. July 1955 pp. 16. Men and Money (Eagle Creek area)
10/22/1949 Days of '98 again at Fairbanks! New gold strik reported madd near Circle. Nuggets big as peas found.
10/28/1949 The above gold strike may be from an old wrecke river steamer. VG.

	GOLD	RUSHES	(Other than Alasksn)
Fraser River	1858	(BEAVER	Spring 1958 pp 36)
		Olessa St.	



in an inco	GOODNEWS BAY
Emp. 11/4/1927/2	Platinum discovery made

GOVERNORS (Alaska) Men, Buildings, and Government (Federal) D.A.Disp. 1/2/1913 New Governor's Mansion completed. First occupied by Gov. Clark. D.A.Disp. 8/3/1916 pp.4; Promoter H.D.Reynolds, who 'put skids! under Gov. Brady in the Valdez Railroad swindle, is again trying to promote a smelter in Alaska. V.G. See 1913 TOTEM of J.H.S. for story of the Governors Mansior THERE IS MORE ON A CARD THIS FILE HEADED 'ALASKA GOVERNORS' Emp. SEE PAPERS FOR APRIL AND MAY 1924 FOR RESULT OF VOTE FOR GOVERNOR OF ALASKA Cash Cole won. (May 7, 1924; 8) Emp. 1/17/1925 Gov. Bone moves his offices out of the old 'fire trap' on 5th St., to the 5th floor of the Goldstein Building. See card on John Green Brady. (Pathfinder Oct. 1920) See card on Kinkead, J.H. First Gov. of Alaska. 2/28/1938/8 Gov. Wilford B. Hoggatt, 6th Gov. of Ala ka 1906 to 1909, died in the East. 5/4/1942 John Weir Troy, 73 died at St. Ann's Hosp. Came to Skag in 1889 etc. VG pict. and history of him. FOR NAMES, DATES OF ALL SEE INSIDE COVER BOOK 35

(2)	GOVER	NORS		
and the standard states of			of Alask	a
				State of the second second
0	all from first	to Componin	Book 35	· n Cover
2. D.A.Disp	. 7/7/1915 Ex-	Gov. Sulze	r is coming	g to Alaska
to develop	p his Sulzer Co	pper Mines	. He says	S.E.Alaska
should be	come the State	of Seward,	S.W.Alaska	the State
of Sumner	and the rest o	f the coun	try remain	a Territor
until deve	elopment and po	pulation b	ecome such	as to aff-
ord State	100d.		the second second second second	
Jan. 27, 1931	6 Ex. Gov. Sco	tt Cardell	e Bone 75	died in
Santa Barl	bara, Calif. fo	llowing a	heart attac	He was
Gov. from	1921 to 1925 di	uning the	Handing ada	inistratio
He was a	former newspape:	n man	nar arns au	THTC OT G OT O
				nemes a contrata to
6/10/1941/6	"Just Call Me	Governor"-	Gov. and	1 4 former
Governors	are in Juneau	today. Co	v. Riggs, (Jeo. A Park
John W. T	roy and E. Grue	ning.		
1/16/1945 G	ov. Tom Riggs,	71. died.	Was on Ale	ska hounday
Comm. 1900	6 to 1913 and Ge	ov. from 1	918 to 1921	Leover
widow, son	and daughter.	The Tron T	10 00 1921	. Leaves
12001, 501	a muna aunBurger.			-

2/24/1953 B.F.Heintzleman is Governor; Waino Hendrickson Sec. of Alaska; and Bob DeArmond, Sec. to Gov.

GOVERNORS of Alaska 7/29/1929/8 Ex. Gov. John F.A. Strong, dies in Seattle Some good History in this article in the Empire. 1/28/1936 Gov. Scott C.Bone, 75, died in Santa Barbara. 5/15/1951/8 Comdr. Edw. Chester, aid to Gov. Gruening, transferred to active duty on the ship "Dexter" out of Boston.

GUSTAVUS

Strawberry Point.

Emp. 3/16/1915 Capt Malcolm Campbell left for Hoonah today, to take his "Chlopeck No. 2" out of winter quarters. He was then to take several head of cattle to Strawberry Point where two families were homesteading. Emp. 5/14/1955 8210 acres to be restored to public entry. 8/22/1938 Gustavus may get big air-base.

GYPSUM

P.O., Mine, etc.

D.A.Disp. 3/8/1901 pp.4; Gypsum discovered on Chichagof Island by a Mr. Rinehart of Tacoma, Wn. about a year ago.
D.A.Disp. 5/21/1902 The Gypsum Co. is to open up soon. Financed by Tacoma capital and interests.

D.A.Disp. 3/26/1918 pp.8; Fire destroyed the Gypsum Mines camp at 17:30 on Mar. 23, 1918. Article says the mine was discovered 17 years ago and has been in operation for 10 or 12 years. etc....

Empire: 3/15/1919 pp.8; Selmar Jacobsen the diver who made the dives on the sunken "Princess Sophia", dove in the flooded mine shafts at Gypsum to secure the steam pumps etc. Supt. A.G.Mosier says the mine will be pumped out and worked again. There is 40' of water in the shaft. Empire: 9/22/1919 pp. 5 Gypsum Mine is again flooded by heavy rains. Works stops. Empire: 1/27/1920 Mine again being pumped out.

Emp. 3/28/1921/6 Big barge "Palmyra" towed by Steam tug, "Daniel Kern" is at Gypsom unloading coal and will take a load of gypsum on her Southbound trip. 2/22/1939/6 Gypsum mines given new impetus by Dave Housel 4/29/1939/8 J.H.Tarman of S.F. backing the rich Camel Gypsum mine at Ionkeen Cove is in Juneau today. 6/5/1940/2 Dave Housel to resume work at Gypsum